
Frankenjura

Bamberg Areas Upper Wiesenttal Ailsbachtal Püttlachtal Gößweinstein Trubachtal Pegnitztal Hirschbachtal



Sebastian Schwertner

PANICO ALPINVERLAG

Introduction

Northern Frankenjura is the most important climbing area in Germany. In 1975 Kurt Albert started marking routes he had climbed free, with a red dot at the start. This was the beginning of the redpoint generation. Today there are more than 8000 climbing routes in northern Bavaria between the cities of Nuremberg, Bamberg and Bayreuth. The grading is in UIAA grades. The comparison to the French scale, the YDS and the British grades is on page 207. Most routes require a 60 meter rope, and 8 - 10 quickdraws. Nuts and slings aren't nessecary unless you want to do one of the few crack lines (Bückling at Bärenschlucht or Luftballondach at Schüttersmühler Wand).

In this guide book only the best cliffs for hard routes above UIAA grade 8 (fr. 7a, E5 6b or YDS 5.11d) are included. The 100+ crags and 2000+ routes should keep most climbers busy for a lifetime. Northern Frankenjura is divided into 8 areas which are introduced by a short overview with a detailed map showing parking and approach. Each topo has a short text giving details about approach, orientation and general information. Each cliff has one or more topos with numbering going from left to right. The ratings, who did the first ascent, the year (as far as known) and a short comment are given for each route.

If you've done most of the routes in this book, why not learn some German and grab the Kletterfuehrer Frankenjura Band 1 and Band 2 for 8000 routes of all grades. In these 2 books almost every cliff is listed. The first volume (Band 1) describes the cliffs of the nothern part of Frankenjura (Wiesenttal, Goessweinstein, Puettlachtal, Ailsbachtal, Schesslitz Area, Kleinziegenfelder Tal, Baerental and Niesten). The cliffs in the southern part (Trubachtal, Betzenstein, Spies, Pegnitztal, Hirschbachtal and Lehenhammertal) are part of a second volume called "Kletterfuehrer Frankenjura Band 2".

A map can be found on the last page of this book. For a more detailed orientation 2 maps are recommended: UK L 29 (Naturpark Fraenkische Schweiz/Veldensteiner Forst) by Bayerisches Landesvermessungsamt, scale 1:50 000 and "Bayern Nord" by Mairs Geographischer Verlag sold in most book shops and Shell stations, scale 1:200 000.



Forget about Powerbar! Frau Walter serving her famous cakes at Gasthof Eichler Foto: Jörg Zeidelhack

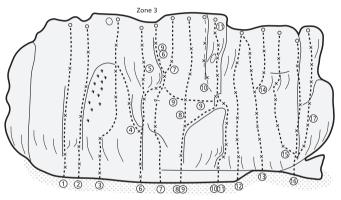


Holzgauer Wand (closed Feb 1st until July 31st)

25 🕺

This group of cliffs is called "Altes Schloss" and has some of the best endurance routes in the 10th grade on the right-hand side. On the left are great routes on steep rock littered with pockets of all sizes and shapes. Only the middle wall is closed from Feb 1st until July 31st.

Approach: From Kleinziegenfeld drive towards Weismain. 1,3 km after the yellow end-of-village sign is a parking area on the L. Follow a path 80 m uphill into the forest. Stairs on the L lead to the right-hand side of the cliffs. **GPS:** N 50°02.050. E 11°12.213



- 1 Linke Verschneidung
- 2 Holzgauer Verschneidung
- 3 Angst im Nacken
- 4 Holzgauer Weg
- 5 Direkter Ausstieg
- Direkter Dohlenweg ₩ 6
 - 7 Der unmenschliche Polsterer
 - 8 Nutzlos
 - Alter Dohlenweg 9
 - 10 Project
 - Igelweg 11
 - 12 Very Little Green Man
 - 13 Ostwand
 - 14 Ääi watt iis?
- * 15 Für Charles Mingus
 - Ostriss 16 17 Golem

E. Hoffmann 60 I the left-hand corner, take a few wires 5+ 5+

7+

7

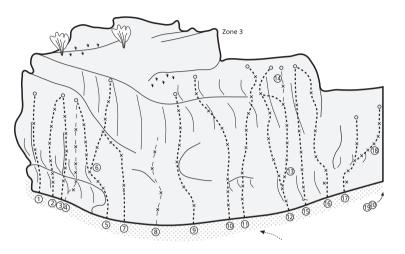
- maybe if you've done everything else here
- 7+ K. Bauernschmitt I steep pocketed rock, a little runout
- 6+ F. Dassler 29 (6- a1) I nice moves up the corner
- 8 J. Linhöft I the crux is pulling over the bulge on small pockets
- 7-great climbing up the big corner 8+
 - A. Dauven 99 | a little contrived variation
- 9-B. Leuthäuser 89 I hidden holds make this one hard to on-sight 6
 - A. Neumeister 28 I the easiest way through this wall
 - T. Dremel 80 I steep and tricky corner
- 8 K. Bauernschmitt I long moves off the ground
- 8+ K. Thon 72 (a2 5) I the start used to be a lot easier
- 8+ H. Andelt 01 | right-hand finish to Ostwand
- 8-K. Bauernschmitt I good moves through a steep roof 6-
- K. Thon 71 I not as bad as it looks
 - not as good as it looks



¥ 11

쓨 15


Holzgauer Wand 70 8 0 25 👔 🖊 👗 🦏 9




1	Milchstraße	9+/10-	W. Thon 88 I unusual and steep crack line
2	Snatch away	10-	M. Bock 97 I these pockets can eat your fingers
3	Max & Moritz	10	P. Dümig 97 1 shallow jams, only for masochists
4	Project		
5	Blowjob	10-	M. Eichhorn 93 1 tricky moves at the crux
6	Apollofalter	10/10+	M. Bock 98 1 a good linkup, without the no-hands rest on the L $$
7	Plastikfieber	10-	M. Kies 91 I easy start for the bouldery upper wall
8	Project		
9	Casablanca	10-	1st free: C. Seidel 90 travels through the big roof
10	Lancelot	10-	C. Seidel 91 I even harder, good moves on pockets
11	Highlander	10-	C. Seidel 93 I not a give-away for the grade
12	Nikita	10-	C. Seidel 90 I pumpy and tricky with a great finish
13	Des Mos	10+	G. Köstermeyer 94 1 a little contrived variation of Nikita
14	Project		
15	Hänsel ohne Gretel	10	HJ. Cron 01 I bouldery start, pumpfest to the top
16	Nimué	9	Tamara Schlemmer 90 1 many great moves
17	Coppa Banana	9-	H. Gräf 90 I the crux is pulling over the roof
18	L'eau rage	9+/10-	Karin Anders 05 I pumpy climbing along the lip
19	Footloose	9+	J. Schulz 04 I short bouldery route around the corner
20	Seeed	9/9+	J. Schulz 06 I the last route on the R

14

A 1



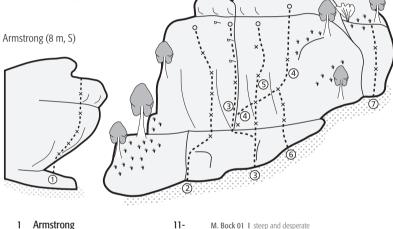




For some climbers "Action Directe" is reason enough to come to Frankenjura. The wall is very steep and pocketed. There's often a nice breeze up here, when it's too hot and humid elsewhere.

Approach: In Krottensee drive towards Maximiliansgrotte. 1,6 km past Maximiliansgrotte is a parking lot on the R. Park here. Cross the road and walk uphill to 2 small towers. Follow the green trail straight past some rocks with boulder problems. Turn L and walk through another gap between the cliffs. After 100 m the cliff will be on your L.

GPS: N 49°38.082, E 11°36.162



- Armstrong
- 2 Action Directe
- 3 Feiste Fäuste
- Teddys Wampe 4
- 5 Slimline 6 Mawis Wampe
- 7 Sachsenboulder

- M. Bock 01 I steep and desperate
- 11 W. Güllich 91 I the most coveted line in Frankenjura
- 9 1st RP A. Flitsch 87 | overhanging technical corner
- 9+/10- A. Flitsch 87 I the direct version called Slimline is much better 10-
 - W. Güllich 91 | steep cranking on 2 finger pockets
- 9+ M. Windisch 95 I reachy over the bulge 9+
 - short, sh!tty and sharp



Krottenseer Turm 8 25 10



Krottenseer Turm and Maximilianswand are some of the best and most popular places in summer. There are 70+ routes for climbers of all abilities. And a nice pleasant setting in a cool forest.

Approach: In Krottensee drive towards Maximiliansgrotte. 2,1 km past Maximiliansgrotte park on the L. Follow the trail into the forest and keep R to the cliffs.

GPS: N 49°38.088, E 11°36.875 × × (2) 67 80 (45)

10+

11-

9

10-

9/9+

- **Boiling Point** 1
- Richard Holzberger Ged.-Weg 2
- Wüsterman 3
- Ira Technokratie 嶽 4
- 5 Wallstreet
- 娄 6 Chasin' the Train
 - 7 Fanal
- 8 Hitch Hike the Plane
- Käsekuchen 9
- 10 Vis a vis
- 茶 Westwand 11

- 10-/10 M. Ordnung 94 I powerful and long moves - reachy 7 ! 🖉 K. Albert 72 (6 a1) I hasn't been done in years V. Wüstermann 89 I the blank nothing 9+/10- W. Güllich 84 I bolted by Erich Hunsicker on lead W. Güllich 87 | desperate sequence over the roof 1st free J. Bachar 81 | the first free line here W. Güllich 86 | L hand finish on Chasin W. Güllich 84 I steep, pocketed and pumpy
- 10-M. Kies I a link-up, do it if you've done everything else here
- 10-T. Meier 94 | just another one
- 8 1st RP J. Drömmer I pumpy pulling on good holds

G 11

G 12

